

Vergennes Planning and Environment Linkages Study:
Land Use Visioning

Addison Planning Commission Meeting October 16, 2023







Today's Goals

- Better understand Addison's character and vision for the future
- Link Addison's planning work to the PEL Study's road concepts
- Discuss upcoming Land Use Workshops

Today's Agenda

- Study overview
- Screening of concepts
- Concepts as they stand now
- Review of zoning regulations
- Roadway examples
- Land use visioning workshops





Study Overview



What is a Planning and Environment Linkages (PEL) study?

- PEL is a collaborative approach to transportation decision-making that considers environmental, community, and economic goals
- •The goal of PEL is collaboration with stakeholders to better inform and accelerate a project moving forward and being built



Why are we doing a PEL study in and around Vergennes?

- Previous studies indicated regional agreement that truck volume in downtown Vergennes should be addressed.
- PEL study allow us to go:
 - Wider in our outreach and engagement
 - Deeper into details, including conceptual design and land use

Goal is for region to come to consensus on path forward

- VTrans and ACRPC role in PEL study is to facilitate regional process,
 NOT to decide path forward
- In absence of consensus from the region, change is unlikely





Where are we?

PEL Study (tasks completed)

- Started in 2021
- Define what we are working towards (Purpose and Need Statement)
- Narrow down full list of concepts

PEL Study (to do)

- now thru end of 2024
- Land use visioning
- Conceptual design
- Evaluation of concepts
- Implementation options
- Finalize report

Find funding

unknown timeline

Design & Engineering

- 7 13 years
- Conceptual, Draft and Final Design
- Environmental Studies including NEPA
- Permitting
- Right-of-Way Acquisitions

Construction

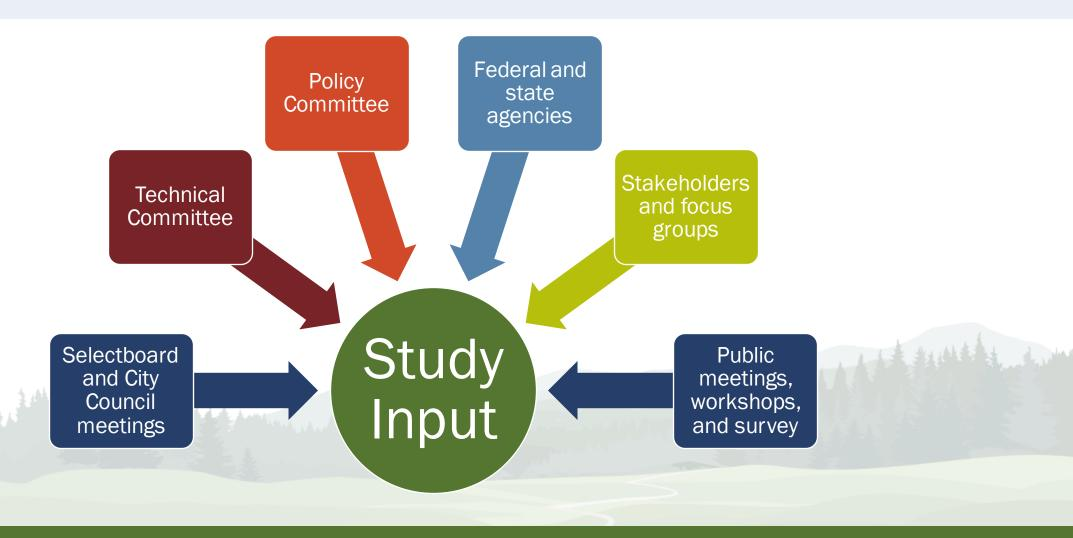
• 2 - 4 years

What we are doing as part of this study

If the study concludes construction is needed, these are the steps which would occur next.

The study may conclude that construction is not needed.

Collaborative Approach







Screening Fall 2022 – Spring 2023



Purpose and Need Statement

The *purpose* is to reduce the impacts of through truck traffic, including safety, congestion, noise, vibration, and dust on Route 22A in downtown Vergennes. Transportation solutions that reduce truck related quality of life impacts should also meet the mobility, safety, and economic vitality needs of Vergennes and the neighboring communities.

A summary of the *needs* identified are detailed below.



Mobility and Access: Maintain opportunities for the movement of freight in the region and minimize and/or mitigate traffic impacts to other transportation corridors



Safety, Circulation and Resilience: Support the continued movement, resilience and safety of travel through downtown Vergennes and in the neighboring communities.



Quality of Life: Improve the quality of life and minimize negative property and environmental resource impacts in downtown Vergennes and neighboring communities.



Land Use: Support local and regional land use plans and policies and state land use goals.



Economic Vitality: Promote economic vitality of downtown Vergennes, goods movement in Vergennes and neighboring communities, and support rural economy.

Concepts were evaluated by multiple criteria (Screening Phase)



Mobility & Access

Maintain freight mobility throughout the region

Improve access to destinations in downtown Vergennes for all modes

















Safety, Circulation & Resilience

Support circulation through and within region for ALL users

- Motorized
- Active transportation (walkers, bicyclists, and transit riders)
- Freight

Improve overall safety

- Minimize conflict point
- Improve visibility

Improve connectivity of road network

- Increase resilience with alternate routes
- Positive impact for eme rgency response

Quality of Life & Environment

Reduce truck noise and emissions

Support community character

Avoid impacts to vulnerable natural resources

- Rivers and streams
- Wetlands
- Flood hazard areas
- Threatened and endangered species

Minimize impacts to protected

land & agricultural soils

- Prime agricultural soils
- Conserved land
- State and municipal land

Land Use

Aligns with existing land uses

Aligns with future land uses and goals

Aligns with statewide goals

Identify proximity to existing development:

- Residential properties
- Nursing homes
- Medical facilities
- Educational facilities

Economic Vitality

Promote economic vitality in downtown Vergennes

Promote regional economic vitality

Equity

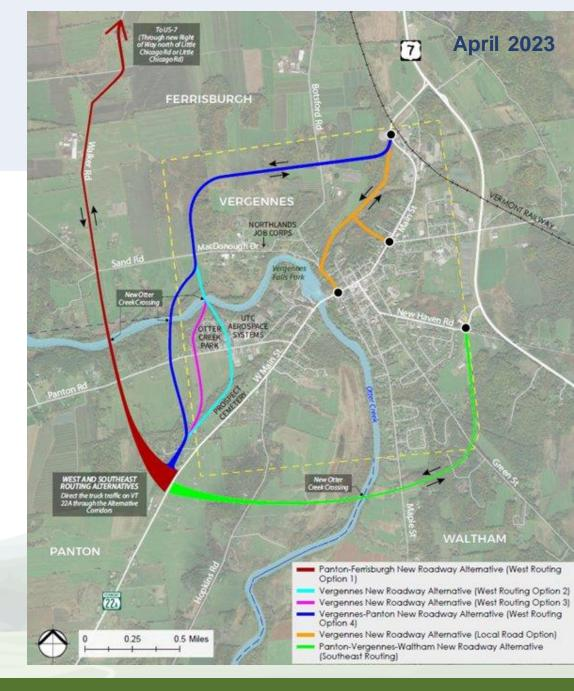
Balance the distribution of transportation resources

Avoid impacts to surrounding communities, including disproportionate impacts to environmental justice communities

Full screening process provided in the April 2023 Technical Memo at https://vergennespel.com/study-documents/

Screening Approach

- 13 concepts were considered, including improvements to existing roadways, new roadways, and other freight modes
- Primary screening scored concepts according to a variety of factors based on the Purpose and Need.
 - 7 concepts were dismissed
- Secondary screening was conducted using existing mapped data.
 - 1 concept was dismissed (Red)
- 5 concepts recommended for further study as well as the "no build" concept
- Tech memo is available on study website: https://vergennespel.com/study-documents/





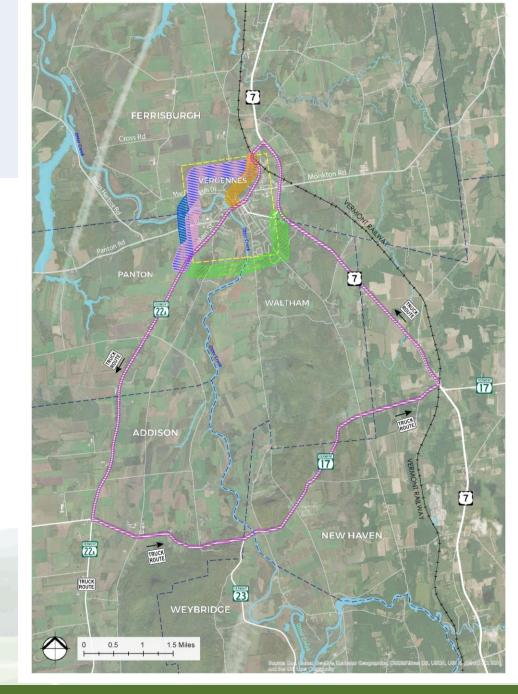


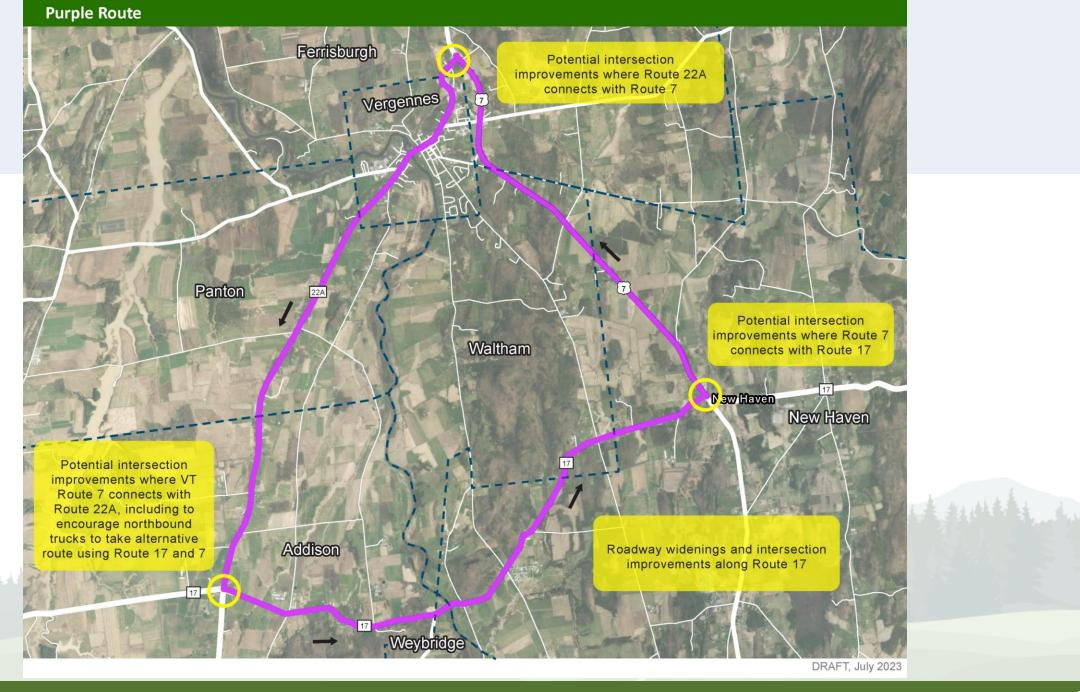
Concepts as they stand now



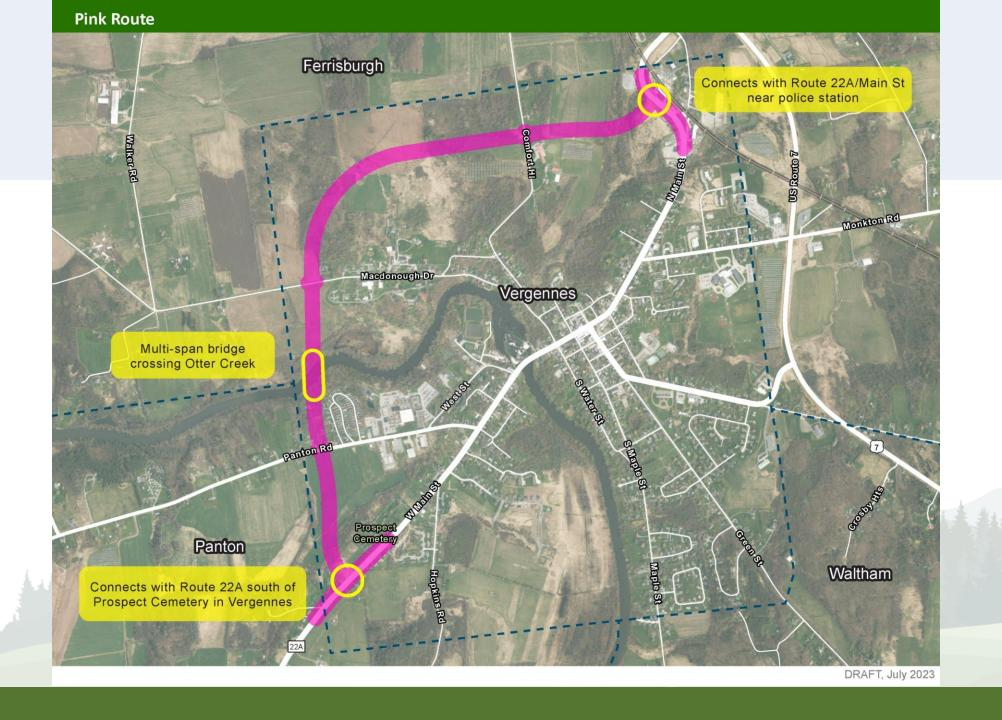
Route Concepts

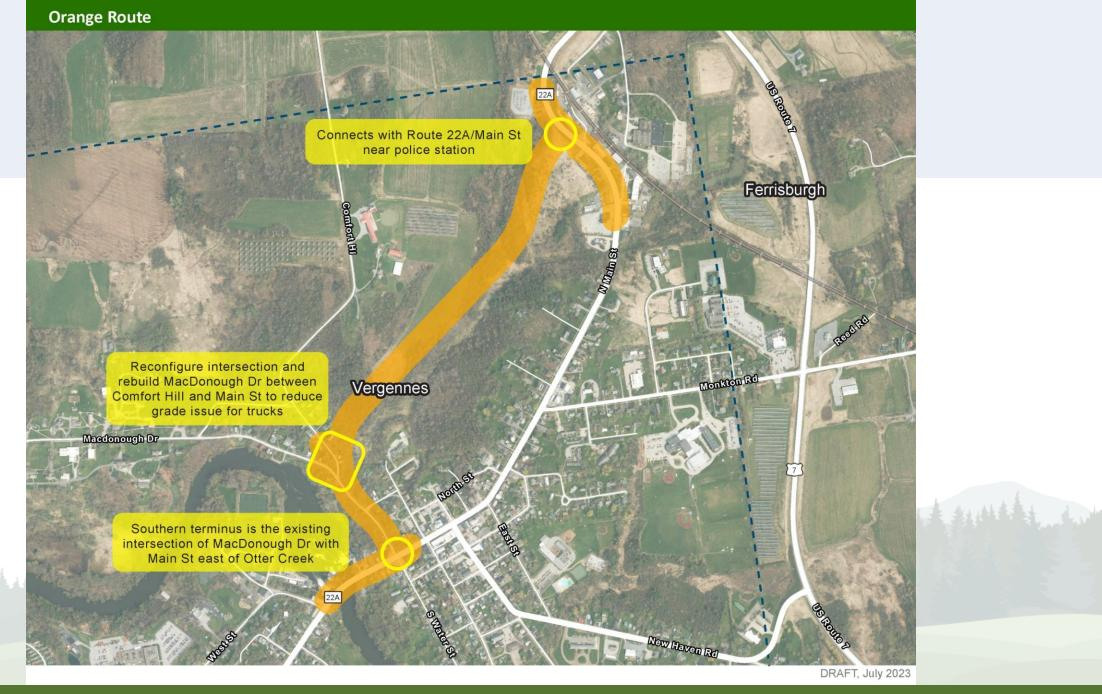
- 4 new roadways
- 1 concept that improves existing roadways
- No Build option that would maintain Route
 22A in its existing configuration
 - Continual maintenance and repairs would be performed to ensure the safety of the traveling public
 - Safety measures would be implemented to the extent feasible and practical.

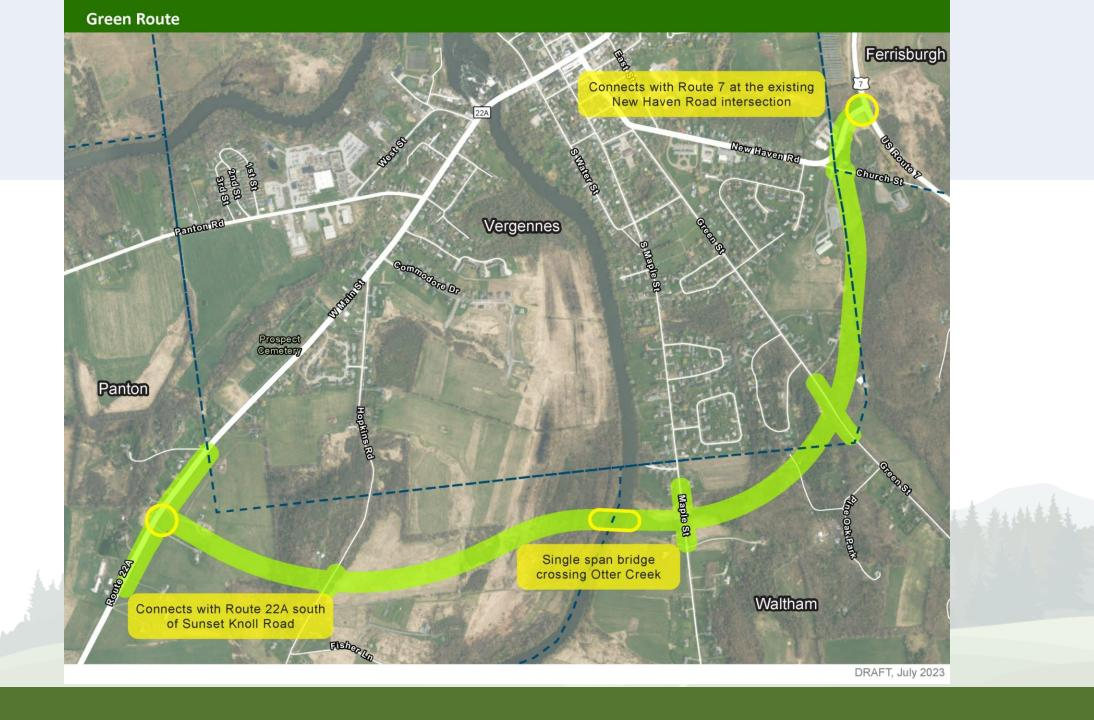














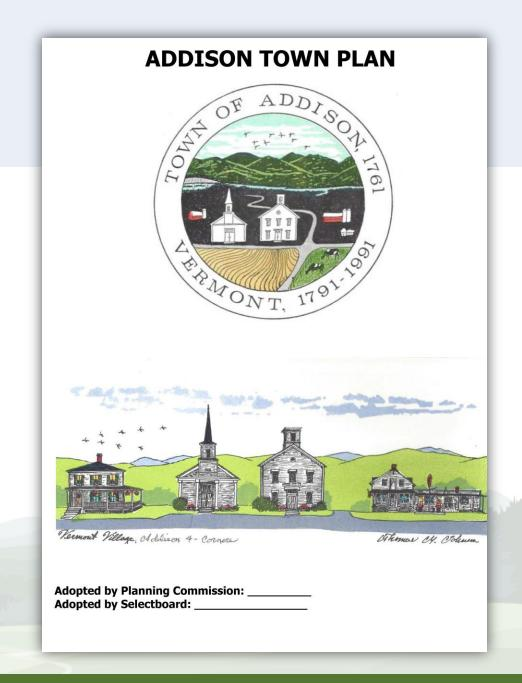


Review of Addison Planning



Based on its Town Plan, Addison Values:

- Agricultural land and farming
- Responsible use of local natural resources for clean industry and recreation
- Efficient community services that support quality of life, particularly public safety, health and welfare
- Bylaws that support flexible and creative land use in response to site conditions and preservation goals
- Local business vitality that is supported by targeted community investment
- Land use planning that provides development opportunities while preserving agricultural, open, and forest lands, as well as scenic vistas and property values
- What else does Addison value?



Waltham New Haven Addison Weybridge

Addison Zoning Districts

Conservation District
Low Density
Residential/
Agricultural District
Recreation District
Shoreland
Residential District
Village
Neighborhood
Commercial District

Source: Town of Addison; ACRPC June 25, 2019

Waltham New Haven Addison Weybridge 23

Addison Zoning Districts and Route Concepts

Conservation District
Low Density
Residential/
Agricultural District
Recreation District
Shoreland
Residential District
Village
Neighborhood
Commercial District

Source: Town of Addison; ACRPC June 25, 2019

Route 17 in Addison ("Purple Route")



Intersection of Routes 22A & 17



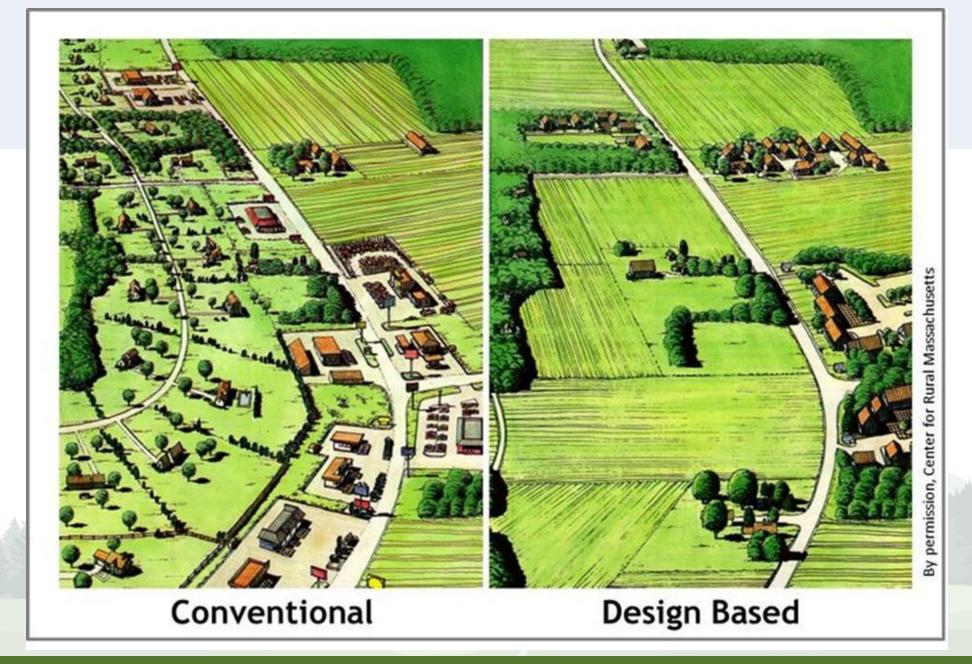
What it Means Implications and Options for Addison

- New road use can support a variety of land uses, which has tradeoffs.
- Access to and from any road, by cross streets and driveways, affects the patterns of land use.
- Consider how road design can align with the Town's planning around:
 - development growth or restriction
 - natural feature stewardship
 - transportation and accessibility
 - public services
 - recreation

For Consideration

- How can community character people, land uses, views, traditions be preserved or enhanced if a road is built or improved?
- Are there land uses along road alignments that would be desirable, or uses that should be avoided?
- Should road improvements support recreational or active transportation projects?
- How would potential access to and from a road, like cross streets or driveways, work best within different parts of the Study area?
- How can this PEL Study support Addison's planning work?

What it Means



27





Food for Thought: Roadway Examples



Route 100 through Morrisville

- Limited access road
- Signalized and unsignalized intersections with side roads
- ■This portion of VT 100 does not intersect with private driveways

Note: The way any new road would intersect with existing roads, such as whether a dedicated turn lane would be necessary, has not been determined.



VT 100 intersection with Stafford Avenue (Google Earth)

VT 15 between St. Michael's College in Colchester and Essex Five Corners



VT 15 multi-use path entering Colchester (Google Earth)

- •Multi-use path, separated from the roadway
- Most of VT 15 along this stretch only intersects with side roads

Note: Lane width, number of lanes, and posted speeds have not been determined for this Study's road concepts.

Further Discussion and Next Steps

Previous questions:

- How can community character people, land uses, views, traditions – be preserved or enhanced if a new road is built?
- Are there land uses along new road alignments that would be desirable, or uses that should be avoided?
- Should a new road support recreational or active transportation projects?
- How would potential access to and from a road, like cross streets or driveways, work best within different parts of the Study area?

Additional questions:

- •What else would you like the Vergennes PEL Study Team to consider?
- •What do you consider to be the keys to a successful community-wide event in for the residents of Addison?
- Are there any existing local community events we can participate in?

Land Use Visioning Workshop

- Approximate month / time
 - November-December / evening
- Take a deeper dive into Land + Use, what matters to us, and our vision
- An opportunity to listen to all voices and generate ideas in an open forum
 - •Are there people or groups that we want to make sure are "in the room"?
- Primarily in person workshops
 - Potential of a virtual workshop
- What will be the best way to work collaboratively?

What does consensus mean?

Levels of Consensus

- 1. I like it, am on board and can easily accept this decision.
- 2. I accept this decision but may have some questions/points to clarify at a later time.
- 3. I can live with this decision even though it may not be my preferred option.

This is our goal for everyone

- 4. I don't agree but I will not block this decision.
- 5. I loathe it and cannot accept this decision.



Source: https://www.linkedin.com/pulse/levels-consensus-group-decision-making-success-leah-mether/

Thank you!

We welcome your input and appreciate your feedback!

Please visit vergennespel.com to join the email list for Study updates.

You can email <u>vergennespel@gmail.com</u> for further information, to submit comments, or to contact the Study team.