

# Vergennes Planning and Environment Linkages Study: Land Use Visioning

New Haven DRB/PC Meeting November 13, 2023





#### **Today's Goals**

- Better understand New Haven's character and vision for the future
- Link New Haven's planning work to the PEL Study's road concepts
- Discuss upcoming Land Use
  Workshops

## **Today's Agenda**

- Study overview
- Screening of concepts
- Concepts as they stand now
- Review of zoning regulations
- Roadway examples
- Land use visioning workshops



# **Study Overview**



## What is a Planning and Environment Linkages (PEL) study?

- PEL is a collaborative approach to transportation decision-making that considers environmental, community, and economic goals
- The goal of PEL is collaboration with stakeholders to better inform and accelerate a project moving forward and being built



## Why are we doing a PEL study in and around Vergennes?

- Previous studies indicated regional agreement that truck volume in downtown Vergennes should be addressed.
- PEL study allow us to go:
  - •Wider in our outreach and engagement
  - •Deeper into details, including conceptual design and land use

#### Goal is for region to come to consensus on path forward

• VTrans and ACRPC role in PEL study is to facilitate regional process, NOT to decide path forward





#### Where are we?

# PEL Study (tasks completed)

- Started in 2021
- Define what we are working towards (Purpose and Need Statement)
- Narrow down full list of concepts

#### PEL Study (to do)

- now thru end of 2024
- Land use visioning
- Conceptual design
- Evaluation of concepts
- Implementation options
- Finalize report

#### Find funding • unknown

timeline

#### Design & Engineering

- 7 13 years
- Conceptual, Draft and Final Design
- Environmental Studies including NEPA
- Permitting
- Right-of-Way Acquisitions

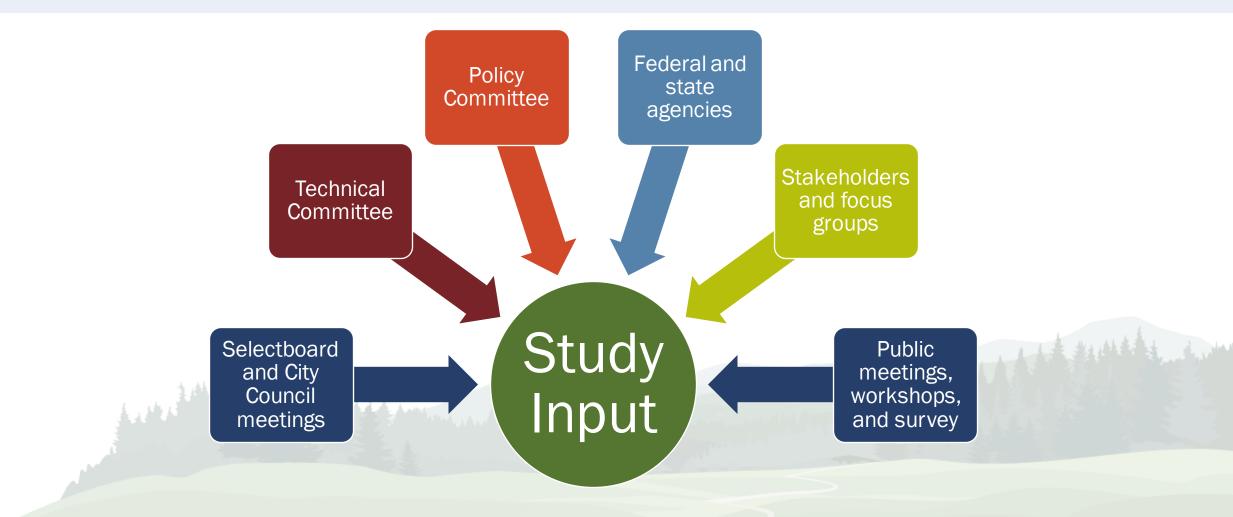
#### Construction

• 2 - 4 years

What we are doing as part of this study

If the study concludes construction is needed, these are the steps which would occur next. The study may conclude that construction is not needed.

### **Collaborative Approach**





## Screening Fall 2022 – Spring 2023



### **Purpose and Need Statement**

The *purpose* is to reduce the impacts of through truck traffic, including safety, congestion, noise, vibration, and dust on Route 22A in downtown Vergennes. Transportation solutions that reduce truck related quality of life impacts should also meet the mobility, safety, and economic vitality needs of Vergennes and the neighboring communities. A summary of the *needs* identified are detailed below.



Mobility and Access: Maintain opportunities for the movement of freight in the region and minimize and/or mitigate traffic impacts to other transportation corridors



Safety, Circulation and Resilience: Support the continued movement, resilience and safety of travel through downtown Vergennes and in the neighboring communities.



Quality of Life: Improve the quality of life and minimize negative property and environmental resource impacts in downtown Vergennes and neighboring communities.

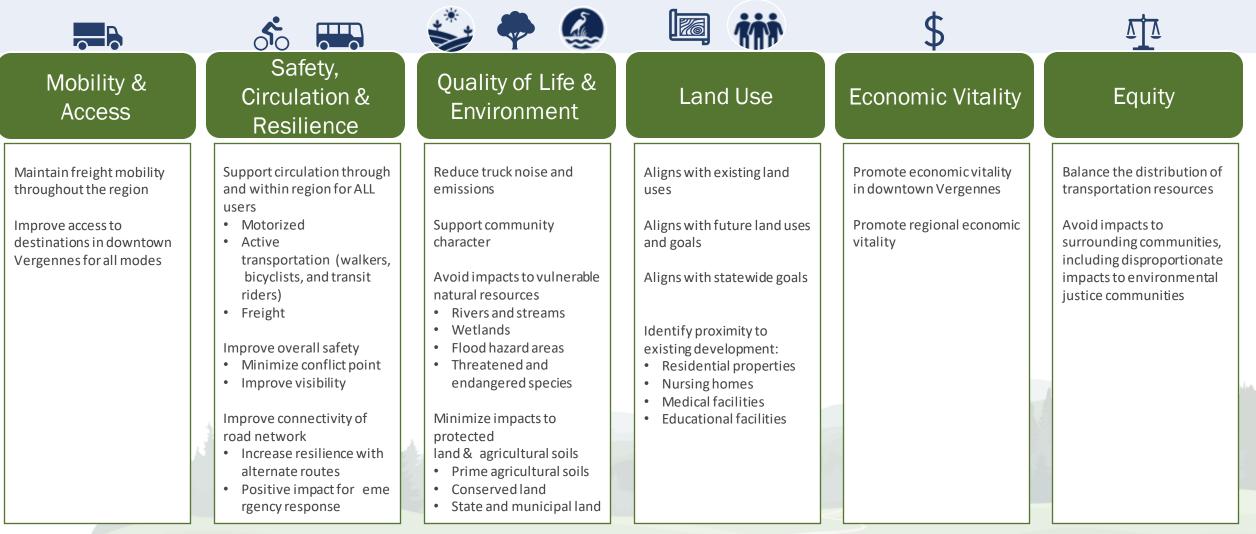


Land Use: Support local and regional land use plans and policies and state land use goals.



Economic Vitality: Promote economic vitality of downtown Vergennes, goods movement in Vergennes and neighboring communities, and support rural economy.

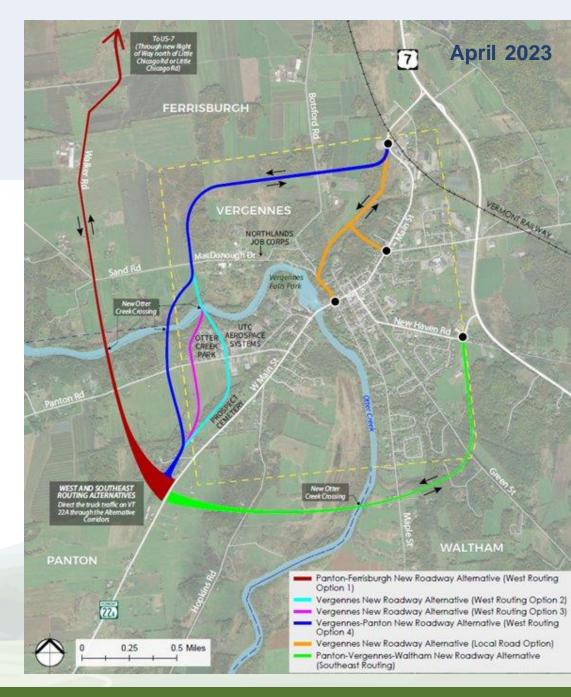
## **Concepts were evaluated by multiple criteria (Screening Phase)**



Full screening process provided in the April 2023 Technical Memo at https://vergennespel.com/study-documents/

## **Screening Approach**

- 13 concepts were considered, including improvements to existing roadways, new roadways, and other freight modes
- Primary screening scored concepts according to a variety of factors based on the Purpose and Need.
  - 7 concepts were dismissed
- Secondary screening was conducted using existing mapped data.
  - 1 concept was dismissed (Red)
- 5 concepts recommended for further study as well as the "no build" concept
- Tech memo is available on study website: <u>https://vergennespel.com/study-documents/</u>





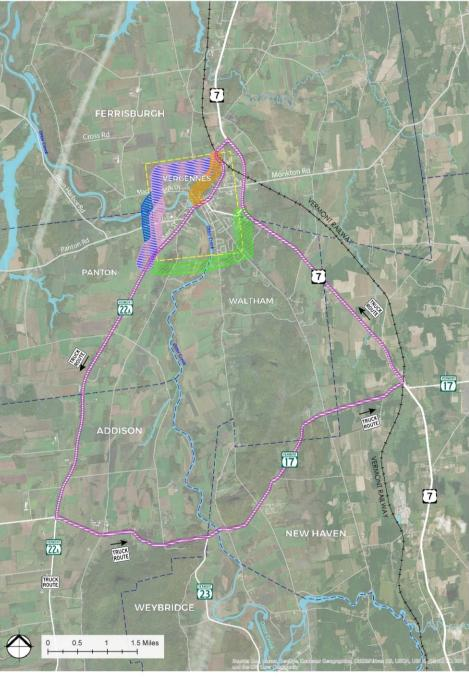
# **Concepts as they stand now**



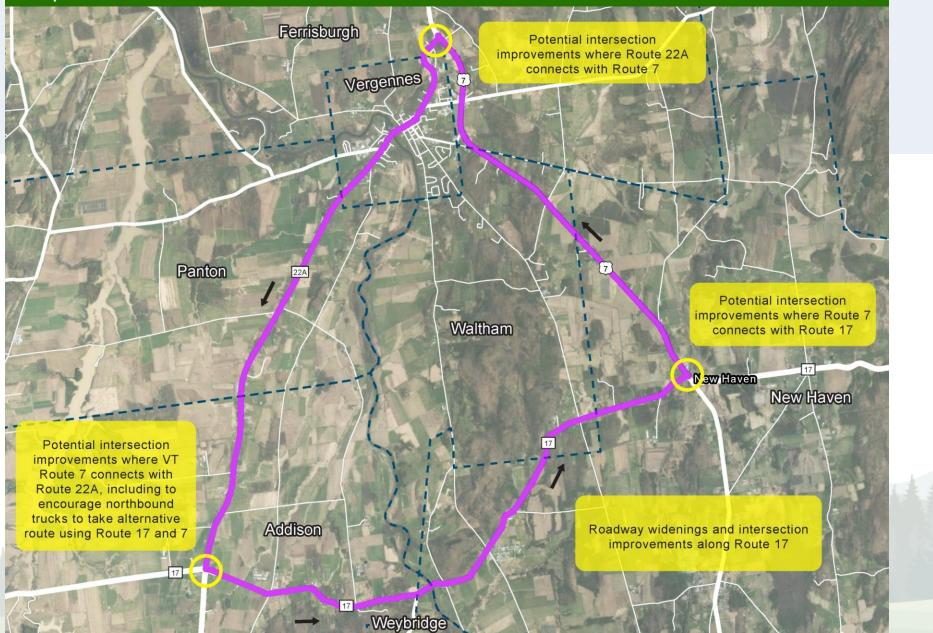
#### **Route Concepts**

- 4 new roadways
- 1 concept that improves existing roadways
- No Build option that would maintain Route 22A in its existing configuration
  - Continual maintenance and repairs would be performed to ensure the safety of the traveling public
  - Safety measures would be implemented to the extent feasible and practical.



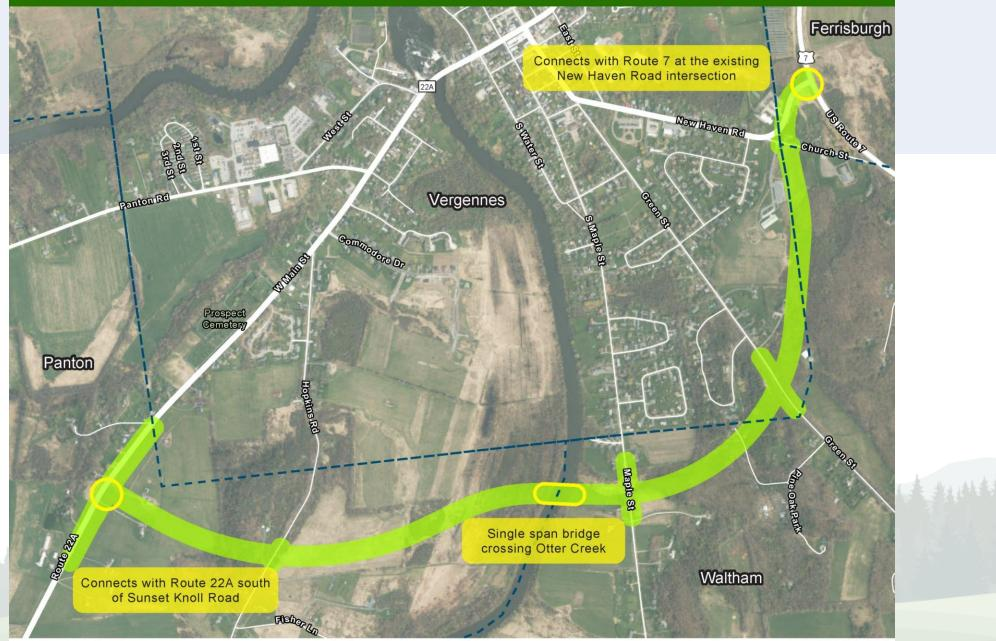


#### **Purple Route**

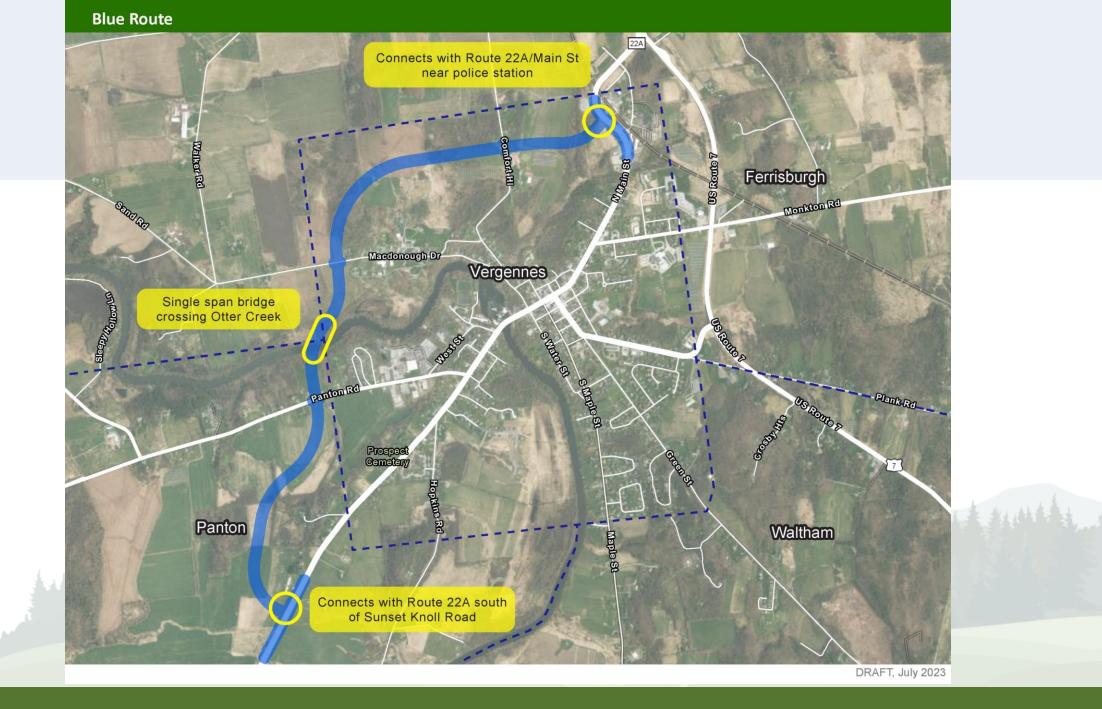


DRAFT, July 2023

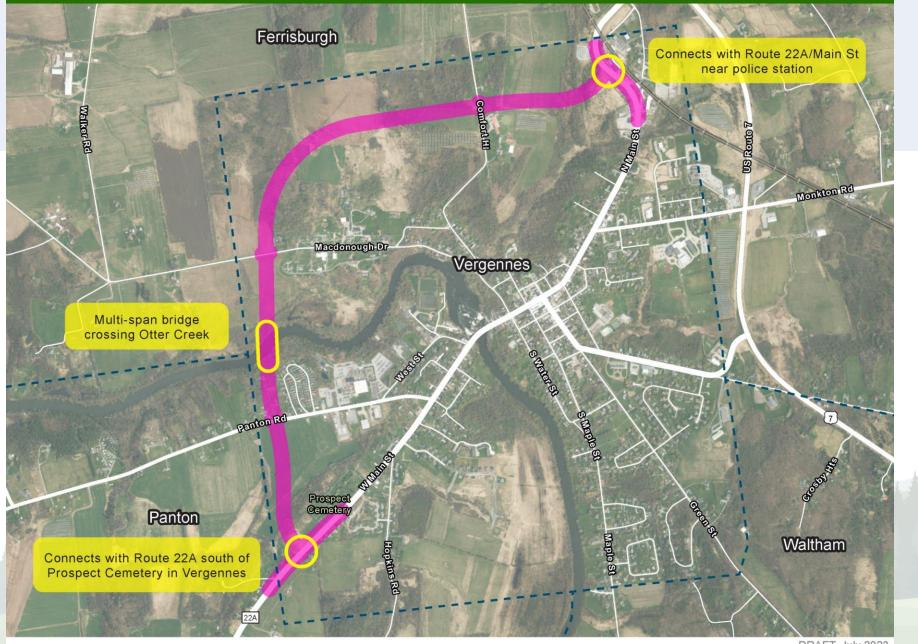
#### **Green Route**




DRAFT, July 2023

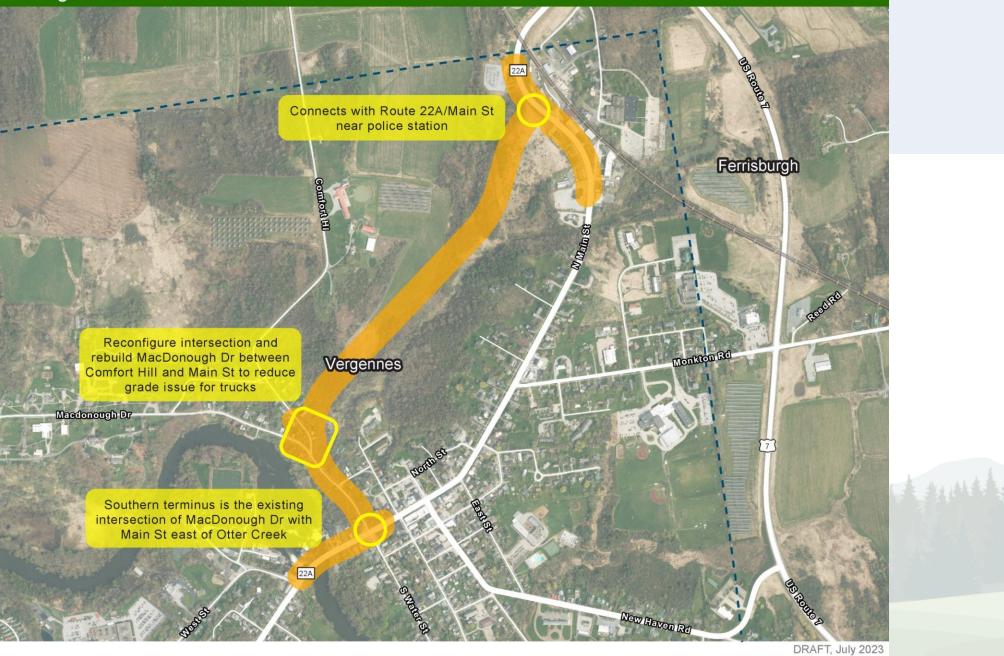


Pink Route



DRAFT, July 2023







# **Review of New Haven Planning**



### **Based on its Town Plan, New Haven Values:**

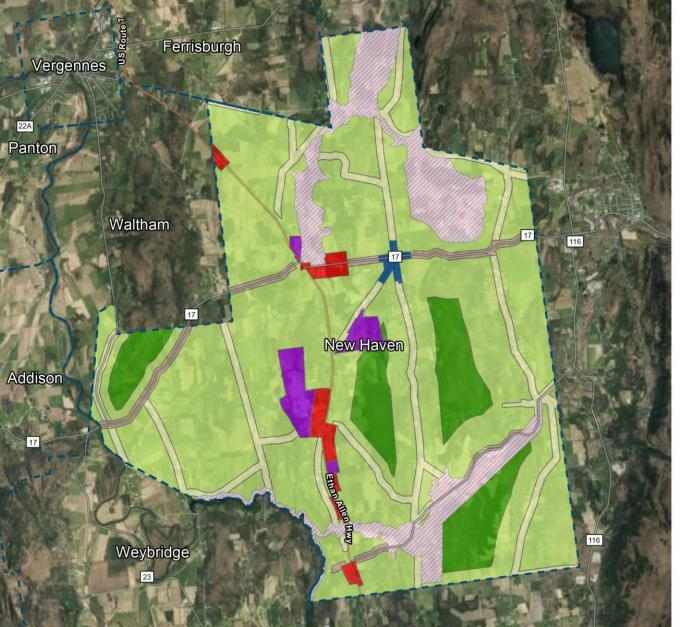
- The Town's rural character, based in its traditional land uses, agriculture as the "backbone of the Town," and its "scenic and fragile" views, including the "view from the road."
- Adaptation to change, such as around new energyefficient technologies, siting of structures, and conservation in a way that supports the integrity of open spaces, economic vitality, views and Town character.
- Diverse housing and business opportunities that support a healthy community for different ages, family structures and incomes, aligned with the traditional patterns of development.
- Balancing the rights of individual property owners with the needs of the community.
- Ground-level rail crossings that are "properly marked and maintained to limit their dangers."
- What else does New Haven value?

#### Town of New Haven

#### Town Plan

Adopted

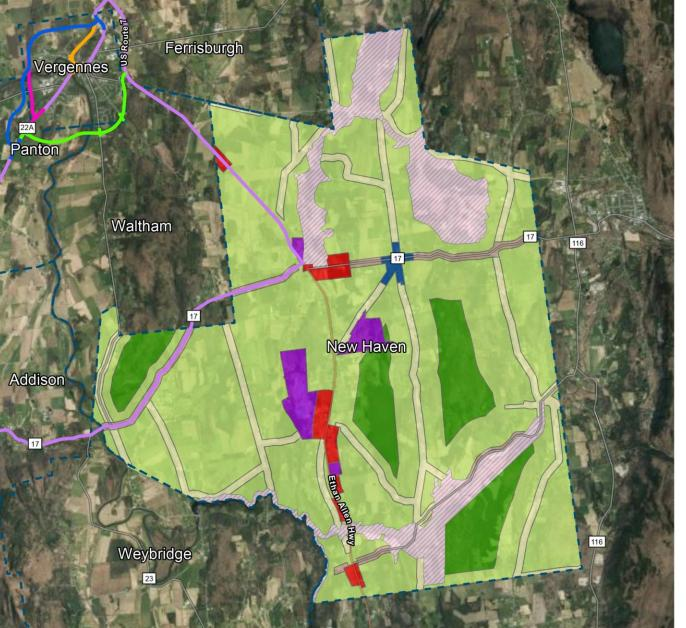
TBD 2021



#### New Haven Zoning Districts



Source: Town of New Haven; ACRPC November 14, 2022



# New Haven Zoning Districts & Route Concepts

Source: Town of New Haven; ACRPC November 14, 2022

Flood Hazard District

Forest District (FD)

Highway Commercial District (HC)

Industrial District

Rural Agricultural District (RA-10)

Rural Agricultural District (RA-2)

Rural Agricultural District (RA-5)

Neighborhood Commercial District

(FHD)

(IN)

(NC)



Intersection of Rt 17 & Rt 7 (Google Earth 9-2021)

## What it Means Implications and Options for New Haven

- New roads or road use can support a variety of land uses, which has tradeoffs.
- Access to and from any road, by cross streets and driveways, affects the patterns of land use.
- Consider how road design can align with the Town's planning around:

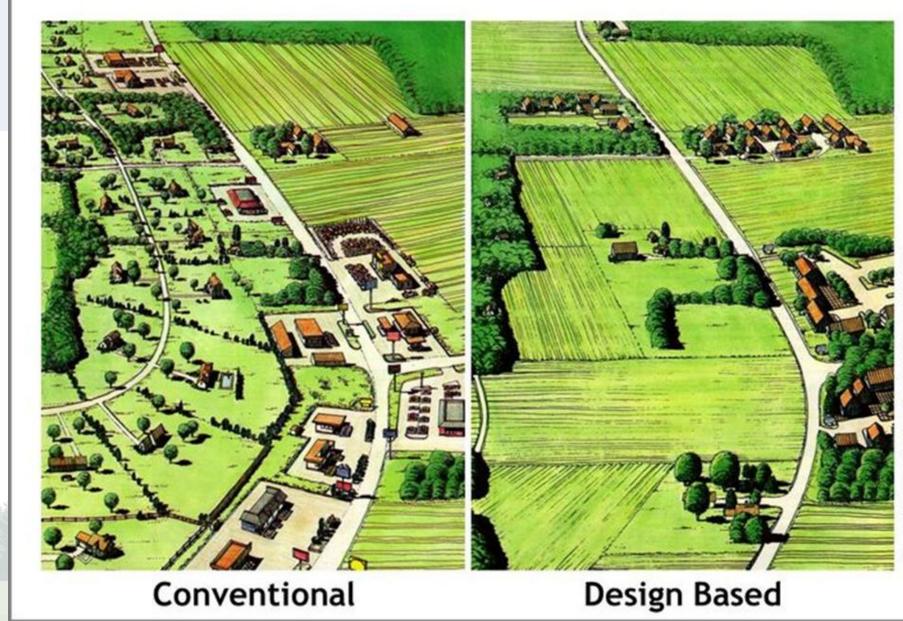
A SA A AMERICAN AND A SA A

- development growth or restriction
- natural feature stewardship
- transportation and accessibility
- public services
- recreation

## **For Consideration**

- How can community character people, land uses, views, traditions be preserved or enhanced if a road is built or improved?
- Are there land uses along road alignments that would be desirable, or uses that should be avoided?
- Should road improvements support recreational or active transportation projects?
- How would potential access to and from a road, like cross streets or driveways, work best within different parts of the Study area?
- How can this PEL Study support New Haven's planning work?

### What it Means



By permission, Center for Rural Massachusetts



## Food for Thought: Roadway Examples



## **Route 100 through Morrisville**

- Limited access road
- Signalized and unsignalized intersections with side roads
- This portion of VT 100 does not intersect with private driveways

**Note:** The way any new road would intersect with existing roads, such as whether a dedicated turn lane would be necessary, has not been determined.



VT 100 intersection with Stafford Avenue (Google Earth)

## VT 15 between St. Michael's College in Colchester and Essex Five Corners



VT 15 multi-use path entering Colchester (Google Earth)

- Multi-use path, separated from the roadway
- Most of VT 15 along this stretch only intersects with side roads

Note: Lane width, number of lanes, and posted speeds have not been determined for this Study's road concepts.

## **Further Discussion and Next Steps**

#### **Previous questions:**

- How can community character people, land uses, views, traditions – be preserved or enhanced if a new road is built?
- Are there land uses along new road alignments that would be desirable, or uses that should be avoided?
- Should a new road support recreational or active transportation projects?
- How would potential access to and from a road, like cross streets or driveways, work best within different parts of the Study area?

#### Additional questions:

- What else would you like the Vergennes PEL Study Team to consider?
- What do you consider to be the keys to a successful community-wide event in for the residents of New Haven?
- Are there any existing local community events we can participate in?

## Land Use Visioning Workshop

244

- Take a deeper dive into Land + Use, what matters to us, and our vision
- An opportunity to listen to all voices and generate ideas in an open forum
  Are there people or groups that we want to make sure are "in the room"?
- 4 In person workshops and 1 virtual workshop
- What will be the best way to work collaboratively?

#### What does consensus mean?

# Levels of Consensus

1. I like it, am on board and can easily accept this decision.

2. I accept this decision but may have some questions/points to clarify at a later time.

3. I can live with this decision even though it may not be my preferred option.

This is our goal for everyone

4. I don't agree but I will not block this decision.

5. I loathe it and cannot accept this decision.

Source: https://www.linkedin.com/pulse/levels-consensus-group-decision-making-success-leah-mether/

#### Thank you!

We welcome your input and appreciate your feedback.

#### Please join us at the Land Use Visioning Workshops: Orange Route – Monday December 4, 6-8 PM, Vergennes Opera House

Pink & Blue Routes – Monday December 11, 6-8 PM, Vergennes Opera House Purple Route – Tuesday December 12, 6-8 PM, Tourterelle Restaurant, Route 7 New Haven Green Route – Wednesday December 13, 6-8 PM, Panton Town Hall

Please visit vergennespel.com to join the email list for Study updates.

You can email <u>vergennespel@gmail.com</u> for further information, to submit comments, or to contact the Study team.